

## London Borough of Islington Traffic Management Order 2024/022

The Islington (Charged-For Parking Places) (Amendment No. 8) Order 2024Made on ...15 February 2024Coming into force on ...16 February 2024

The Council of the London Borough of Islington, after consulting the Commissioner of Police of the Metropolis, in exercise of the powers conferred by sections 45, 46, 49 and 124 of and Part IV of Schedule 9 to the Road Traffic Regulation Act 1984<sup>1</sup> as amended by the Local Government Act 1985<sup>2</sup>, and of all other powers thereunto enabling, hereby make the following Order:-

#### Citation and commencement

 This Order may be cited as The Islington (Charged-For Parking Places) (Amendment No. 8) Order 2024 and shall come into force on the 16<sup>th</sup> of February 2024.

#### Interpretation

2. (1) In this Order:

"Council" means the Council of the London Borough of Islington;

"map schedule legend" means the map schedule legend attached to the Order of 2023 which, when used in conjunction with a map tile, identifies the specific type of parking place designated by Order of 2023 and, where specified, certain of its governing provisions;

"map tile" means an individual map with a specific tile reference, being part of the map based schedule attached to this Order;

"map based schedule" means the collection of map tiles attached to and to be read in conjunction with this Order and listed in Schedule 1 to this Order which depicts the parking places designated by the Order of 2023 and, in conjunction with either the map schedule legend or a map tile label, or both, identifies the

<sup>1</sup> 1984 c.27

<sup>2</sup> 1985 c.51

type of each particular parking place and, where specified, certain of its governing provisions:

Provided that the Council does not accept responsibility for any inaccuracies contained in the Ordnance Survey data relied upon to create the map based schedule and where a parking place is depicted in the map based schedule, that parking place will continue to apply irrespective of any subsequent changes that have been made to the underlying Ordnance Survey data;

"the Order of 2023" means The Islington (Charged-For Parking Places) (Consolidation) Order 2023<sup>3</sup>, as amended; and

- (2) Any reference in this Order to any enactment shall be construed as a reference to that enactment as amended, applied, consolidated, re-enacted by or as having effect by virtue of any subsequent enactment; and
- (3) Unless the context otherwise requires, any expression used in this Order which is also used in the Order of 2023 shall have the same meaning as in that Order.

### Substitution of map tiles and amendments of the Order of 2023

- 3. Whilst this Order continues in force and without prejudice to the validity of anything done or to any liability incurred in respect of any act or omission before the coming into operation of this Order, the Order of 2023 shall have effect as though:
  - a) in respect of any map tile attached to that Order and specified in column 1 of Schedule 1 to this Order, there were substituted by the map tile attached to this Order in Schedule 3 and specified in relation thereto in column 2 of Schedule 1 to this Order.

### Designation of Parking Places and application of the Order of 2023 thereto

4. (1) Each area on a highway identified in the map-based schedules as a parking place and by way of the map schedule legend as an area signed or marked out, or both, for the use therein of specified classes of vehicles following the conditions specified in this Order in relation to that parking place, is a designated parking place.

<sup>&</sup>lt;sup>3</sup> LBI 2023/001

- (2) A parking place shall be bounded on one side of its length by the edge of the carriageway and be an area marked either by a traffic sign or by another method of indicating the extent of a parking place as specified in the Traffic Signs Regulations and General Directions 2016<sup>4</sup>.
- (3) The provisions of the Order of 2023 (other than Articles 4 and 14) shall apply to each area designated as a parking place by this Order as if in those provisions any reference to a parking place included a reference to each area designated as a parking place by this Order.

#### Installation of parking places and placing of traffic signs, etc.

- 5. The Council shall:
  - (a) place and maintain traffic signs indicating the limits of each parking place; and
  - (b) carry out such other work as is reasonably required for the purposes of the satisfactory operation of a parking place.

Dated this fifteenth day of February 2024

Tony Ralph

Director of Environment & Commercial Operations

<sup>4</sup> SI 2016/362

Map tile attached to the Order of 2023 (1)	Map tile attached to this order (2)	Effective date (3)
Map Tile S8 Revision No. 0	Map Tile S8 Revision No. 1	16/02/2024
Map Tile T8 Revision No. 0	Map Tile T8 Revision No. 1	16/02/2024
Map Tile U7 Revision No. 0	Map Tile U7 Revision No. 1	16/02/2024
Map Tile U8 Revision No. 0	Map Tile U8 Revision No. 1	16/02/2024
Map Tile V7 Revision No. 0	Map Tile V7 Revision No. 1	16/02/2024
Map Tile V8 Revision No. 0	Map Tile V8 Revision No. 1	16/02/2024
Map Tile W6 Revision No. 0	Map Tile W6 Revision No. 1	16/02/2024
Map Tile W7 Revision No. 0	Map Tile W7 Revision No. 1	16/02/2024
Map Tile X6 Revision No. 0	Map Tile X6 Revision No. 1	16/02/2024
Map Tile Y6 Revision No. 0	Map Tile Y6 Revision No. 1	16/02/2024
Map Tile AA5 Revision No. 0	Map Tile AA5 Revision No. 1	16/02/2024

# SCHEDULE 1 - see Article 3(a)

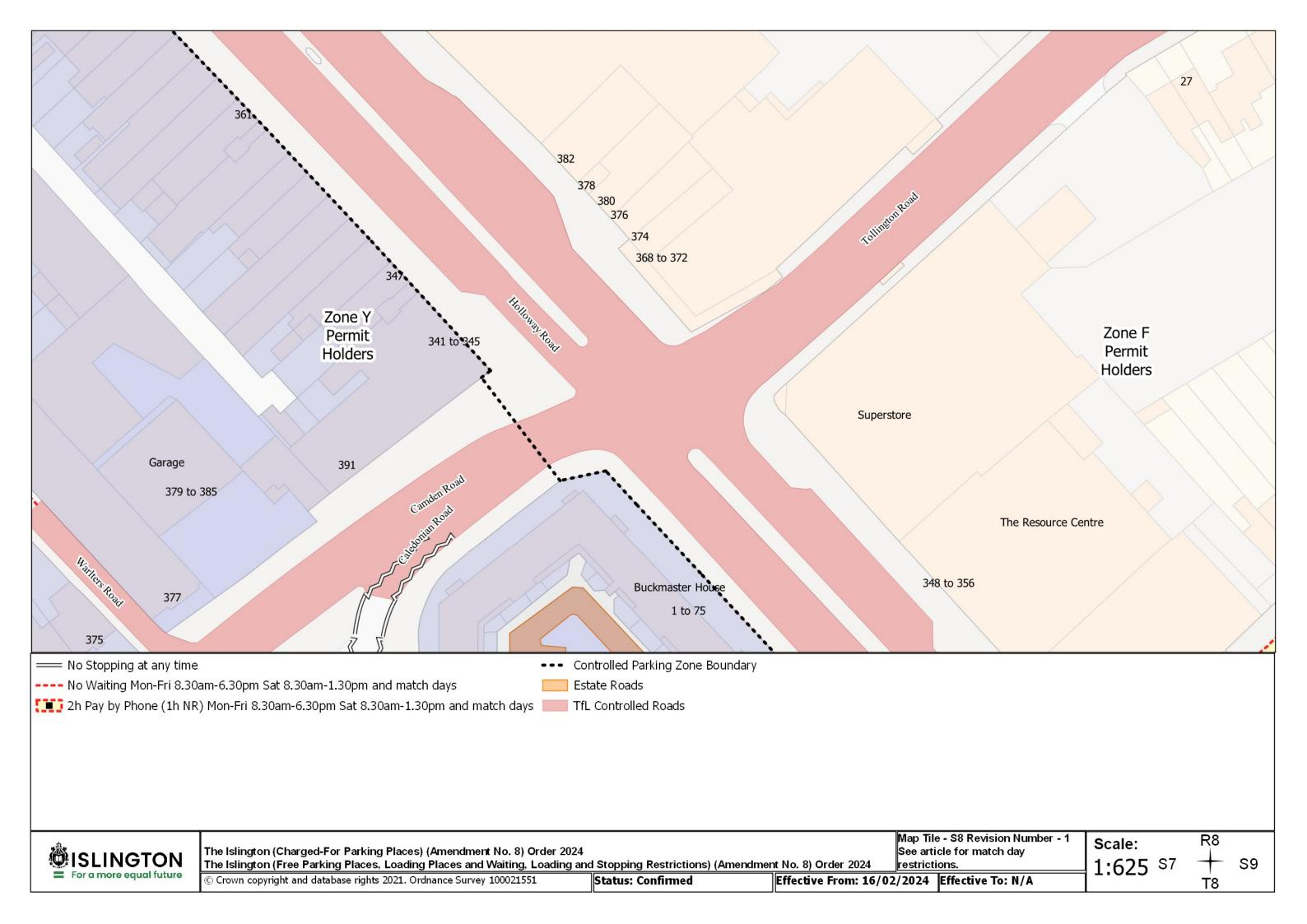
2024/022/4

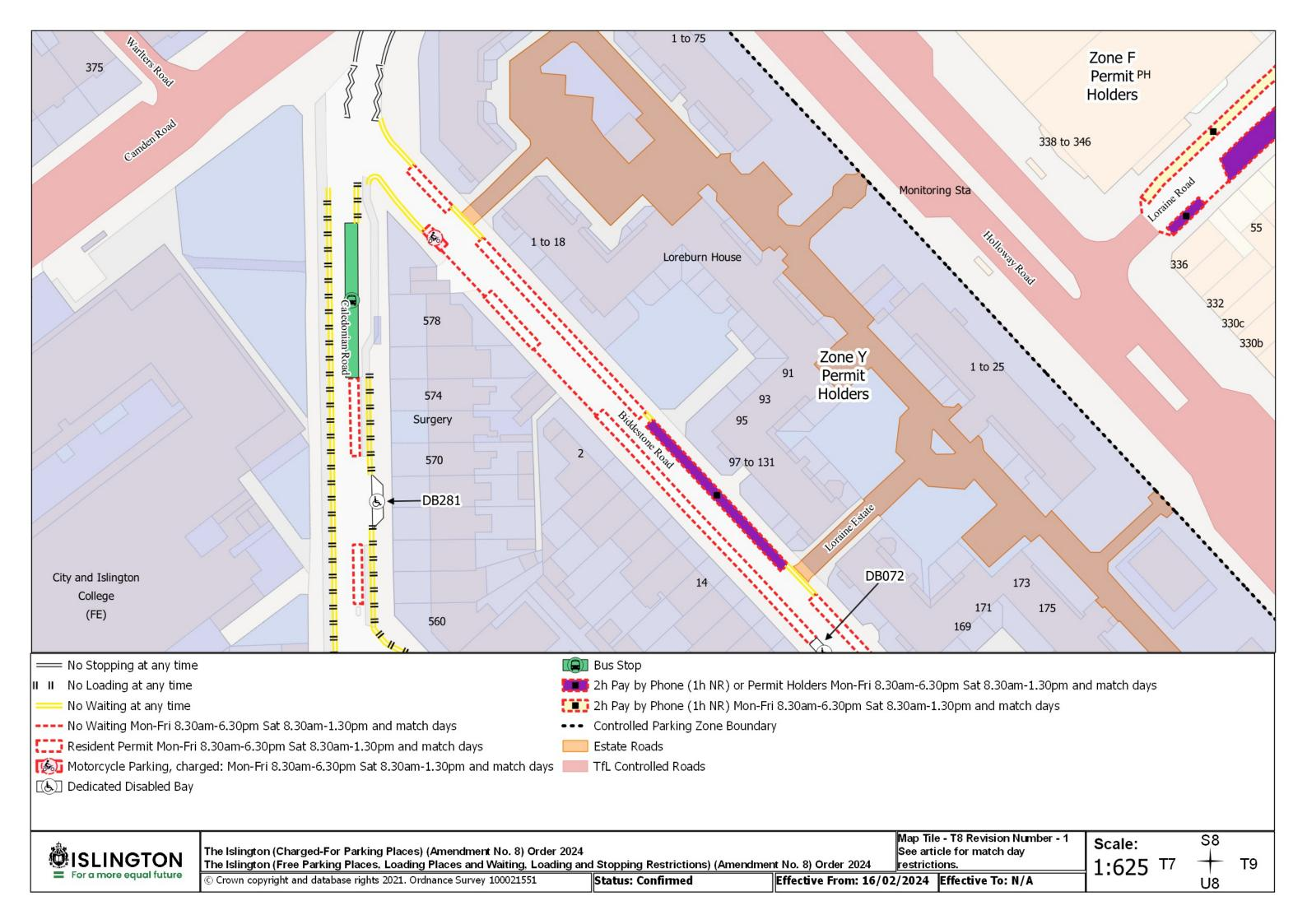
## SCHEDULE 2 – Road Index

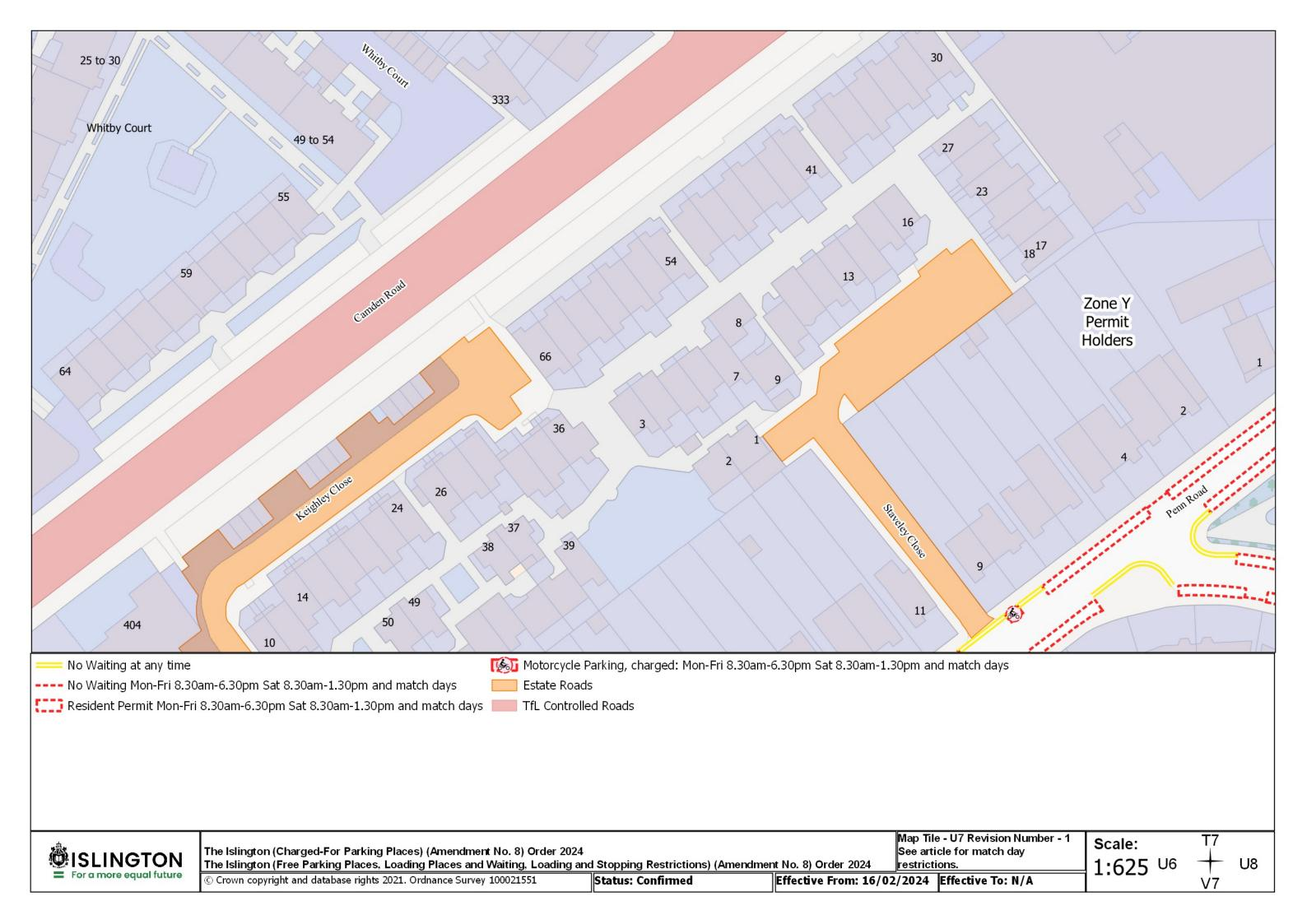
Beacon HillW6, X6Biddestone RoadT8, U8Caledonian RoadS8, T8, U8, V8Camden LaneAA5Camden MewsAA5Camden RoadS8, T8, U7, W6, X6, AA5Cardozo RoadW7Cliff RoadAA5Corporation StreetY6Dalmeny AvenueW6Drovers WayAA5Freegrove RoadV7, V8, W7, X6Hartham RoadX6, Y6Hillmarton RoadW6, W7Holloway RoadS8, T8Hungerford RoadW6, W7, X6, Y6, AA5Keighley CloseU7, V7Loraine EstateT8, U8Loraine RoadT8Middleton GroveX6, Y6Middleton MewsX6North RoadAA5Penn RoadU7, U8, V7, V8, W7Quemerford RoadU8, V8Rowstock GardensX6, Y6, AA5Russet CrescentV8Staveley CloseU7, V7Stock Orchard CrescentV8Surr StreetX6, Y6Tollington RoadS8, T8Whitby CourtU7V8Surr StreetX6, Y6Tollington RoadS8, T8Whitby CourtU7V8Surr StreetX6, Y6Tollington RoadS8, T8	Road (1)	Grid Cell (2)
Caledonian RoadS8, T8, U8, V8Camden LaneAA5Camden MewsAA5Camden RoadS8, T8, U7, W6, X6, AA5Cardozo RoadW7Cliff RoadAA5Corporation StreetY6Dalmeny AvenueW6Drovers WayAA5Freegrove RoadV7, V8, W7, X6Hartham RoadX6, Y6Hillmarton RoadW6, W7Holloway RoadS8, T8Hungerford RoadW6, W7, X6, Y6, AA5Keighley CloseU7, V7Loraine EstateT8, U8Loraine RoadX6Middleton GroveX6, Y6Middleton MewsX6North RoadU7, U8, V7, V8, W7Quemerford RoadU8, V8Rowstock GardensX6, Y6, AA5Russet CrescentV8Staveley CloseU7, V7Stock Orchard CrescentV8Sturmer WayV8Surr StreetX6, Y6Tollington RoadS8, T8	Beacon Hill	W6, X6
Camden LaneAA5Camden MewsAA5Camden RoadS8, T8, U7, W6, X6, AA5Cardozo RoadW7Cliff RoadAA5Corporation StreetY6Dalmeny AvenueW6Drovers WayAA5Freegrove RoadV7, V8, W7, X6Hartham RoadX6, Y6Hillmarton RoadW6, W7Holloway RoadS8, T8Hungerford RoadW6, W7, X6, Y6, AA5Keighley CloseU7, V7Loraine EstateT8, U8Loraine RoadT8Middleton GroveX6, Y6Middleton MewsX6North RoadU7, U8, V7, V8, W7Quemerford RoadU7, U8, V7, V8, W7Quemerford RoadU8, V8Rowstock GardensX6, Y6, AA5Russet CrescentV8Staveley CloseU7, V7Stock Orchard CrescentV8Surr StreetX6, Y6Tollington RoadS8, T8	Biddestone Road	T8, U8
Camden MewsAA5Camden RoadS8, T8, U7, W6, X6, AA5Cardozo RoadW7Cliff RoadAA5Corporation StreetY6Dalmeny AvenueW6Drovers WayAA5Freegrove RoadV7, V8, W7, X6Hartham RoadX6, Y6Hillmarton RoadW6, W7Holloway RoadS8, T8Hungerford RoadW6, W7, X6, Y6, AA5Keighley CloseU7, V7Loraine EstateT8, U8Loraine RoadT8Middleton GroveX6, Y6Middleton MewsX6North RoadAA5Penn RoadU7, U8, V7, V8, W7Quemerford RoadU8, V8Rowstock GardensX6, Y6, AA5Russet CrescentV8Staveley CloseU7, V7Stock Orchard CrescentV8Surr StreetX6, Y6Tollington RoadS8, T8	Caledonian Road	S8, T8, U8, V8
Camden RoadS8, T8, U7, W6, X6, AA5Cardozo RoadW7Cliff RoadAA5Corporation StreetY6Dalmeny AvenueW6Drovers WayAA5Freegrove RoadV7, V8, W7, X6Hartham RoadX6, Y6Hillmarton RoadW6, W7Holloway RoadS8, T8Hungerford RoadW6, W7, X6, Y6, AA5Keighley CloseU7, V7Loraine EstateT8, U8Loraine RoadT8Middleton GroveX6, Y6Middleton MewsX6North RoadAA5Penn RoadU7, U8, V7, V8, W7Quemerford RoadU8, V8Rowstock GardensX6, Y6, AA5Russet CrescentV8Staveley CloseU7, V7Stock Orchard CrescentV8Surr StreetX6, Y6Tollington RoadS8, T8	Camden Lane	AA5
Carnden RoadX6, AA5Cardozo RoadW7Cliff RoadAA5Corporation StreetY6Dalmeny AvenueW6Drovers WayAA5Freegrove RoadV7, V8, W7, X6Hartham RoadX6, Y6Hillmarton RoadW6, W7Holloway RoadS8, T8Hungerford RoadW6, W7, X6, Y6, AA5Keighley CloseU7, V7Loraine EstateT8, U8Loraine RoadT8Middleton GroveX6, Y6Middleton MewsX6North RoadAA5Penn RoadU7, U8, V7, V8, W7Quemerford RoadU8, V8Rowstock GardensX6, Y6, AA5Russet CrescentV8Staveley CloseU7, V7Stock Orchard CrescentV8Surr StreetX6, Y6Tollington RoadS8, T8	Camden Mews	AA5
Cliff RoadAA5Corporation StreetY6Dalmeny AvenueW6Drovers WayAA5Freegrove RoadV7, V8, W7, X6Hartham RoadX6, Y6Hillmarton RoadW6, W7Holloway RoadS8, T8Hungerford RoadW6, W7, X6, Y6, AA5Keighley CloseU7, V7Loraine EstateT8, U8Loraine RoadT8Middleton GroveX6, Y6Middleton MewsX6North RoadAA5Penn RoadU7, U8, V7, V8, W7Quemerford RoadU8, V8Rowstock GardensX6, Y6, AA5Russet CrescentV8Staveley CloseU7, V7Stock Orchard CrescentV8Surr StreetX6, Y6Tollington RoadS8, T8	Camden Road	
Corporation StreetY6Dalmeny AvenueW6Drovers WayAA5Freegrove RoadV7, V8, W7, X6Hartham RoadX6, Y6Hillmarton RoadW6, W7Holloway RoadS8, T8Hungerford RoadW6, W7, X6, Y6, AA5Keighley CloseU7, V7Loraine EstateT8, U8Loraine RoadT8Middleton GroveX6, Y6Middleton MewsX6North RoadU7, U8, V7, V8, W7Quemerford RoadU8, V8Rowstock GardensX6, Y6, AA5Russet CrescentV8Staveley CloseU7, V7Stock Orchard CrescentV8Surr StreetX6, Y6Tollington RoadS8, T8	Cardozo Road	W7
Dalmeny AvenueW6Drovers WayAA5Freegrove RoadV7, V8, W7, X6Hartham RoadX6, Y6Hillmarton RoadW6, W7Holloway RoadS8, T8Hungerford RoadW6, W7, X6, Y6, AA5Keighley CloseU7, V7Loraine EstateT8, U8Loraine RoadT8Middleton GroveX6, Y6Middleton MewsX6North RoadAA5Penn RoadU7, U8, V7, V8, W7Quemerford RoadU8, V8Rowstock GardensX6, Y6, AA5Russet CrescentV8Staveley CloseU7, V7Stock Orchard CrescentV8Surr StreetX6, Y6Tollington RoadS8, T8	Cliff Road	AA5
Drovers WayAA5Freegrove RoadV7, V8, W7, X6Hartham RoadX6, Y6Hillmarton RoadW6, W7Holloway RoadS8, T8Hungerford RoadW6, W7, X6, Y6, AA5Keighley CloseU7, V7Loraine EstateT8, U8Loraine RoadT8Middleton GroveX6, Y6Middleton MewsX6North RoadU7, U8, V7, V8, W7Quemerford RoadU8, V8Rowstock GardensX6, Y6, AA5Russet CrescentV8Staveley CloseU7, V7Stock Orchard CrescentV8Surr StreetX6, Y6Tollington RoadS8, T8	Corporation Street	Y6
Freegrove RoadV7, V8, W7, X6Hartham RoadX6, Y6Hillmarton RoadW6, W7Holloway RoadS8, T8Hungerford RoadW6, W7, X6, Y6, AA5Keighley CloseU7, V7Loraine EstateT8, U8Loraine RoadT8Middleton GroveX6, Y6Middleton MewsX6North RoadU7, U8, V7, V8, W7Quemerford RoadU8, V8Rowstock GardensX6, Y6, AA5Russet CrescentV8Staveley CloseU7, V7Stock Orchard CrescentV8Surr StreetX6, Y6Tollington RoadS8, T8	Dalmeny Avenue	W6
Hartham RoadX6, Y6Hillmarton RoadW6, W7Holloway RoadS8, T8Hungerford RoadW6, W7, X6, Y6, AA5Keighley CloseU7, V7Loraine EstateT8, U8Loraine RoadT8Middleton GroveX6, Y6Middleton MewsX6North RoadAA5Penn RoadU7, U8, V7, V8, W7Quemerford RoadU8, V8Rowstock GardensX6, Y6, AA5Russet CrescentV8Staveley CloseU7, V7Stock Orchard CrescentV8Surr StreetX6, Y6Tollington RoadS8, T8	Drovers Way	AA5
Hillmarton RoadW6, W7Holloway RoadS8, T8Hungerford RoadW6, W7, X6, Y6, AA5Keighley CloseU7, V7Loraine EstateT8, U8Loraine RoadT8Middleton GroveX6, Y6Middleton MewsX6North RoadAA5Penn RoadU7, U8, V7, V8, W7Quemerford RoadU8, V8Rowstock GardensX6, Y6, AA5Russet CrescentV8Staveley CloseU7, V7Stock Orchard CrescentV8Surr StreetX6, Y6Tollington RoadS8, T8	Freegrove Road	V7, V8, W7, X6
Holloway RoadS8, T8Hungerford RoadW6, W7, X6, Y6, AA5Keighley CloseU7, V7Loraine EstateT8, U8Loraine RoadT8Middleton GroveX6, Y6Middleton MewsX6North RoadAA5Penn RoadU7, U8, V7, V8, W7Quemerford RoadU8, V8Rowstock GardensX6, Y6, AA5Russet CrescentV8Staveley CloseU7, V7Stock Orchard CrescentV8Surr StreetX6, Y6Tollington RoadS8, T8	Hartham Road	X6, Y6
Hungerford RoadW6, W7, X6, Y6, AA5Keighley CloseU7, V7Loraine EstateT8, U8Loraine RoadT8Middleton GroveX6, Y6Middleton MewsX6North RoadAA5Penn RoadU7, U8, V7, V8, W7Quemerford RoadU8, V8Rowstock GardensX6, Y6, AA5Russet CrescentV8Staveley CloseU7, V7Stock Orchard CrescentV8Surr StreetX6, Y6Tollington RoadS8Warlters RoadS8, T8	Hillmarton Road	W6, W7
Hungerlord RoadY6, AA5Keighley CloseU7, V7Loraine EstateT8, U8Loraine RoadT8Middleton GroveX6, Y6Middleton MewsX6North RoadAA5Penn RoadU7, U8, V7, V8, W7Quemerford RoadU8, V8Rowstock GardensX6, Y6, AA5Russet CrescentV8Staveley CloseU7, V7Stock Orchard CrescentV8Surr StreetX6, Y6Tollington RoadS8, T8	Holloway Road	S8, T8
Keighley CloseU7, V7Loraine EstateT8, U8Loraine RoadT8Middleton GroveX6, Y6Middleton MewsX6North RoadAA5Penn RoadU7, U8, V7, V8, W7Quemerford RoadU8, V8Rowstock GardensX6, Y6, AA5Russet CrescentV8Staveley CloseU7, V7Stock Orchard CrescentV8Surr StreetX6, Y6Tollington RoadS8, T8	Hungerford Road	
Loraine EstateT8, U8Loraine RoadT8Middleton GroveX6, Y6Middleton MewsX6North RoadAA5Penn RoadU7, U8, V7, V8, W7Quemerford RoadU8, V8Rowstock GardensX6, Y6, AA5Russet CrescentV8Staveley CloseU7, V7Stock Orchard CrescentV8Surr StreetX6, Y6Tollington RoadS8Warlters RoadS8, T8	Keighley Close	
Middleton GroveX6, Y6Middleton MewsX6North RoadAA5Penn RoadU7, U8, V7, V8, W7Quemerford RoadU8, V8Rowstock GardensX6, Y6, AA5Russet CrescentV8Staveley CloseU7, V7Stock Orchard CrescentV8Sturmer WayV8Surr StreetX6, Y6Tollington RoadS8Warlters RoadS8, T8	· · · ·	
Middleton MewsX6North RoadAA5Penn RoadU7, U8, V7, V8, W7Quemerford RoadU8, V8Rowstock GardensX6, Y6, AA5Russet CrescentV8Staveley CloseU7, V7Stock Orchard CrescentV8Sturmer WayV8Surr StreetX6, Y6Tollington RoadS8Warlters RoadS8, T8	Loraine Road	Т8
North RoadAA5Penn RoadU7, U8, V7, V8, W7Quemerford RoadU8, V8Rowstock GardensX6, Y6, AA5Russet CrescentV8Staveley CloseU7, V7Stock Orchard CrescentV8Sturmer WayV8Surr StreetX6, Y6Tollington RoadS8Warlters RoadS8, T8	Middleton Grove	X6, Y6
Penn RoadU7, U8, V7, V8, W7Quemerford RoadU8, V8Rowstock GardensX6, Y6, AA5Russet CrescentV8Staveley CloseU7, V7Stock Orchard CrescentV8Sturmer WayV8Surr StreetX6, Y6Tollington RoadS8Warlters RoadS8, T8	Middleton Mews	X6
Penn RoadW7Quemerford RoadU8, V8Rowstock GardensX6, Y6, AA5Russet CrescentV8Staveley CloseU7, V7Stock Orchard CrescentV8Sturmer WayV8Surr StreetX6, Y6Tollington RoadS8Warlters RoadS8, T8	North Road	AA5
Rowstock GardensX6, Y6, AA5Russet CrescentV8Staveley CloseU7, V7Stock Orchard CrescentV8Sturmer WayV8Surr StreetX6, Y6Tollington RoadS8Warlters RoadS8, T8	Penn Road	
Russet CrescentV8Staveley CloseU7, V7Stock Orchard CrescentV8Sturmer WayV8Surr StreetX6, Y6Tollington RoadS8Warlters RoadS8, T8	Quemerford Road	U8, V8
Staveley CloseU7, V7Stock Orchard CrescentV8Sturmer WayV8Surr StreetX6, Y6Tollington RoadS8Warlters RoadS8, T8	Rowstock Gardens	X6, Y6, AA5
Stock Orchard CrescentV8Sturmer WayV8Surr StreetX6, Y6Tollington RoadS8Warlters RoadS8, T8	Russet Crescent	V8
Stock Orchard CrescentV8Sturmer WayV8Surr StreetX6, Y6Tollington RoadS8Warlters RoadS8, T8	Staveley Close	U7, V7
Sturmer WayV8Surr StreetX6, Y6Tollington RoadS8Warlters RoadS8, T8		
Surr StreetX6, Y6Tollington RoadS8Warlters RoadS8, T8		V8
Tollington RoadS8Warlters RoadS8, T8		
Warlters Road S8, T8		· ·
,		
	Whitby Court	U7
Widdenham Road U8, V8		
Williamson Street U7		
York Way AA5		

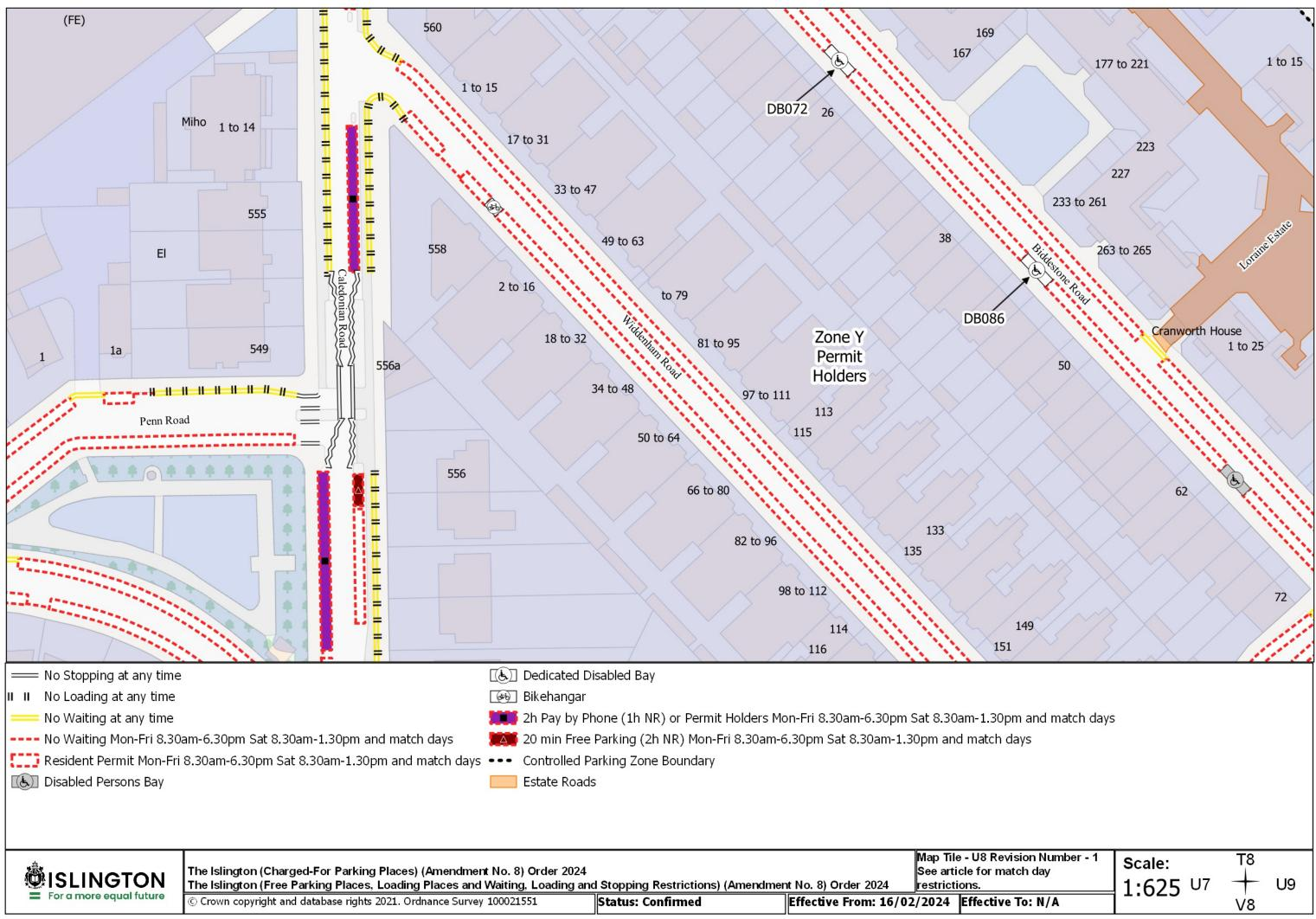
SCHEDULE 3 – Substituted map tiles (See Article 3(a) and Schedule 1)

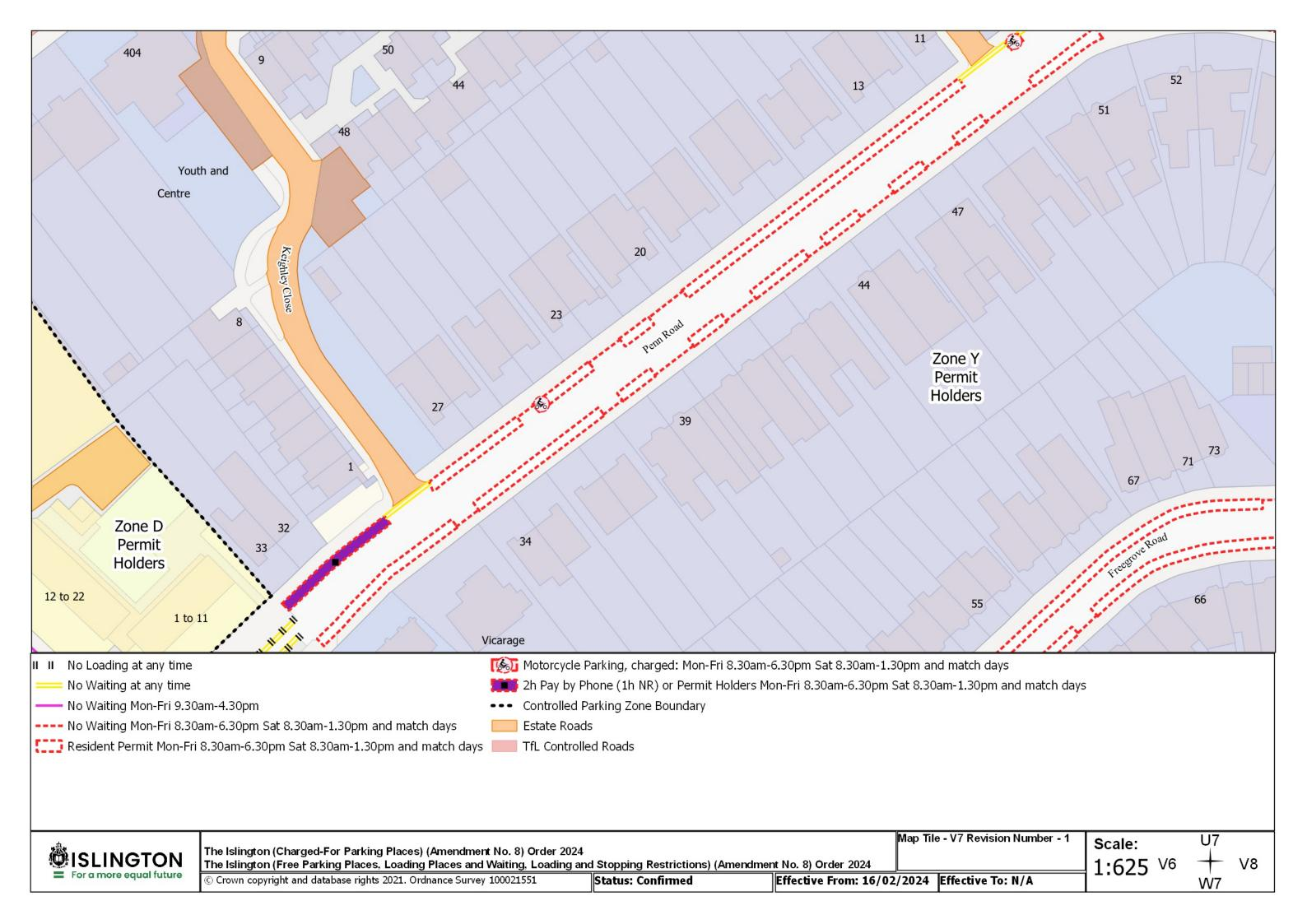
2024/022/6

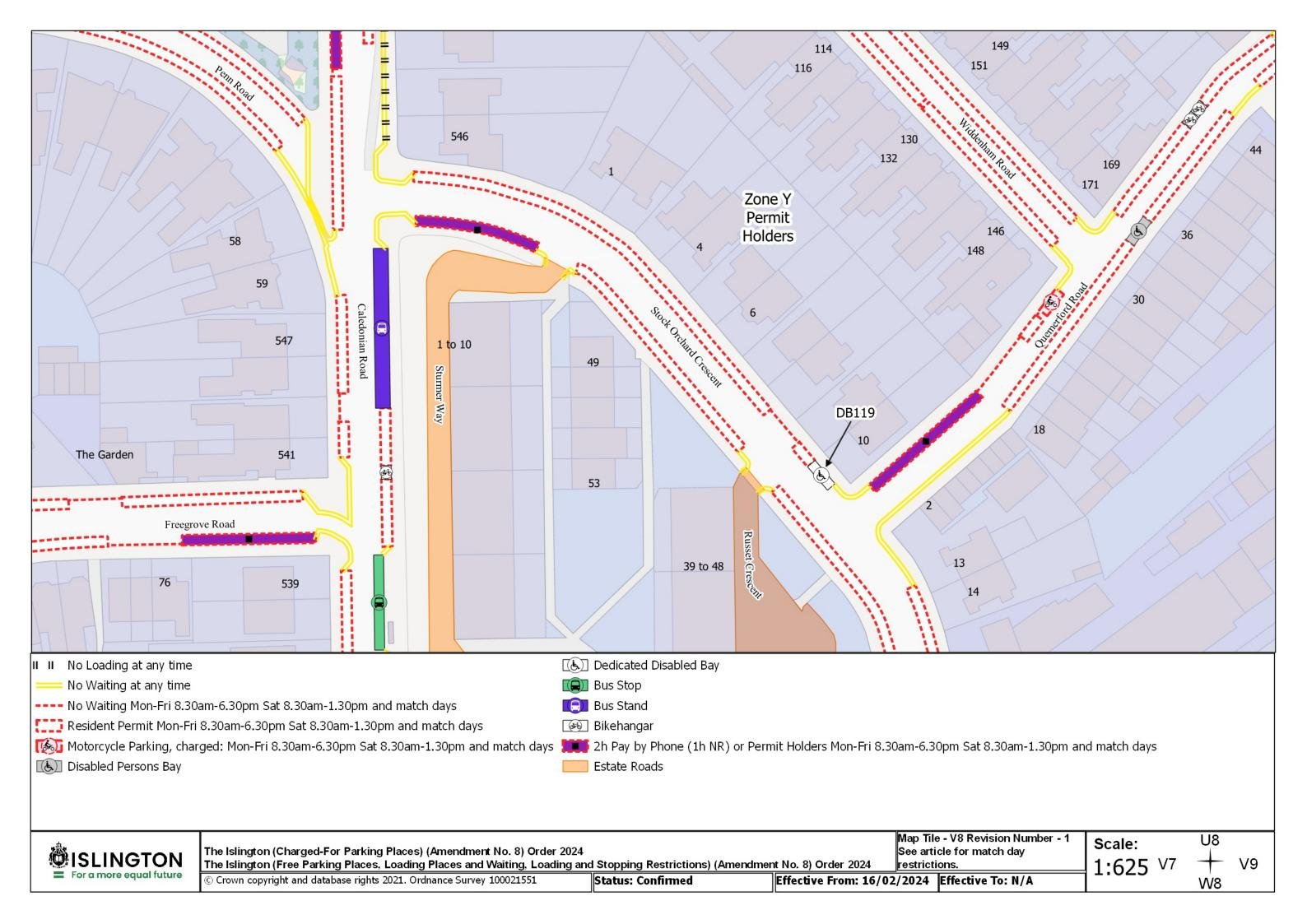


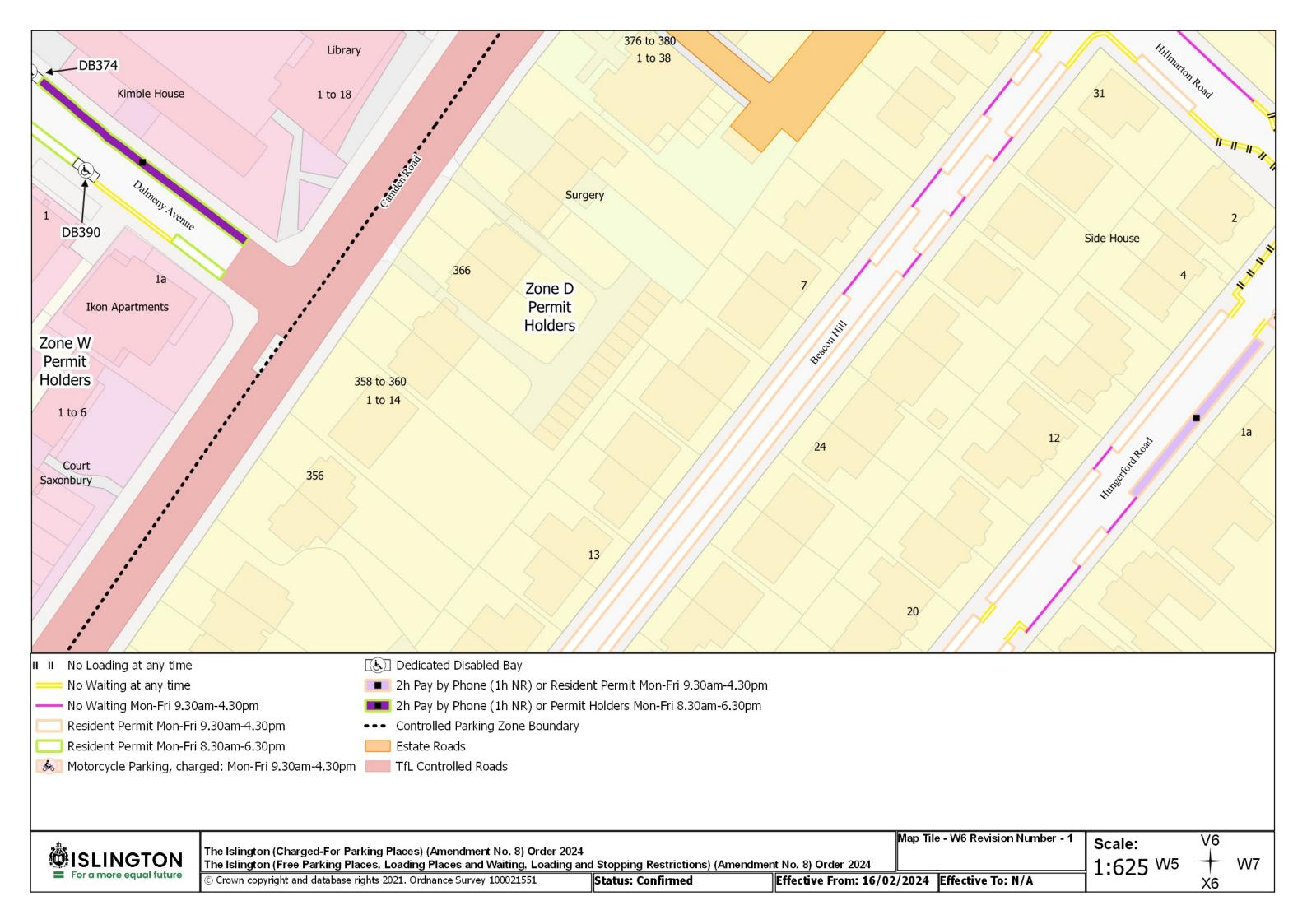


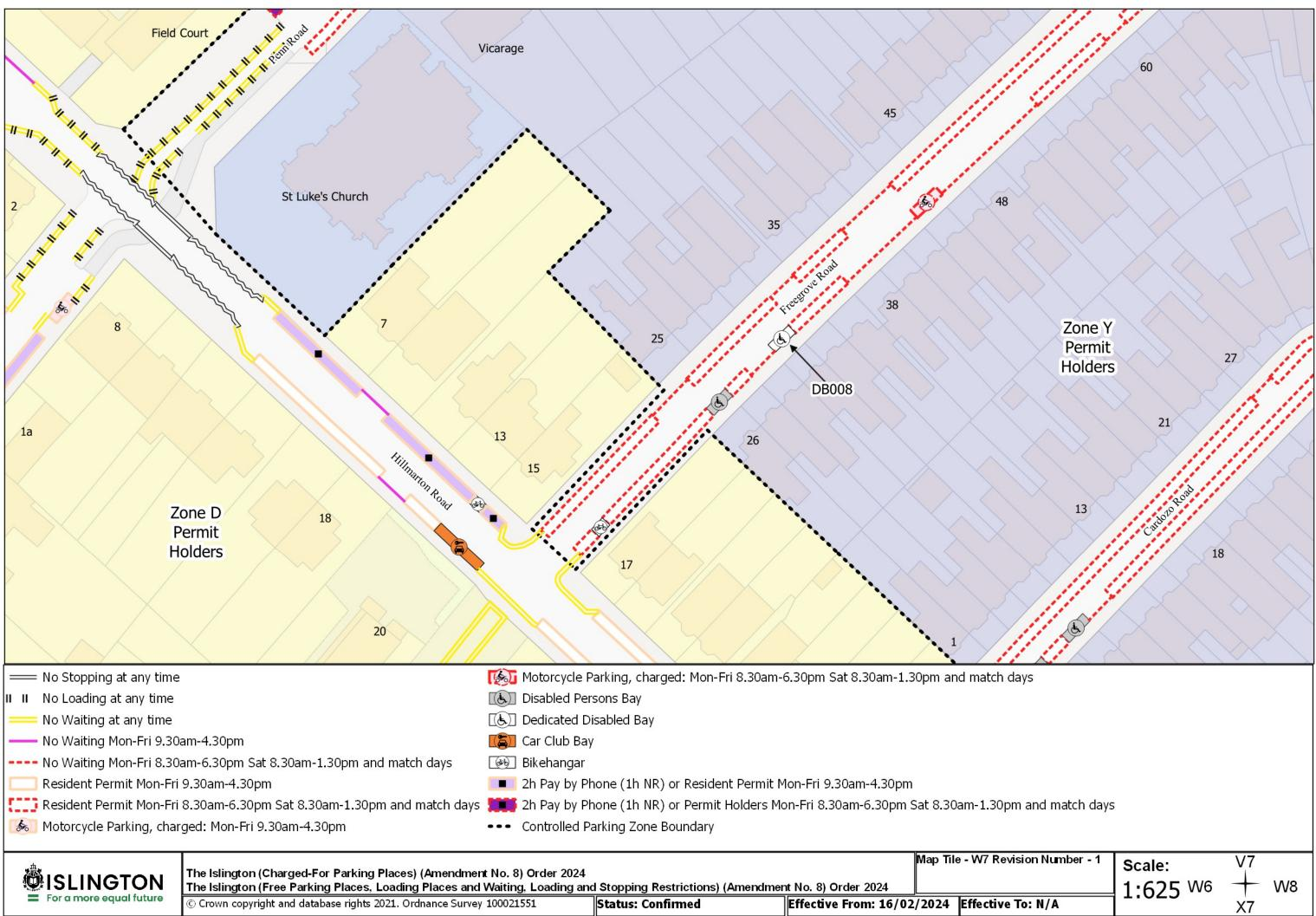




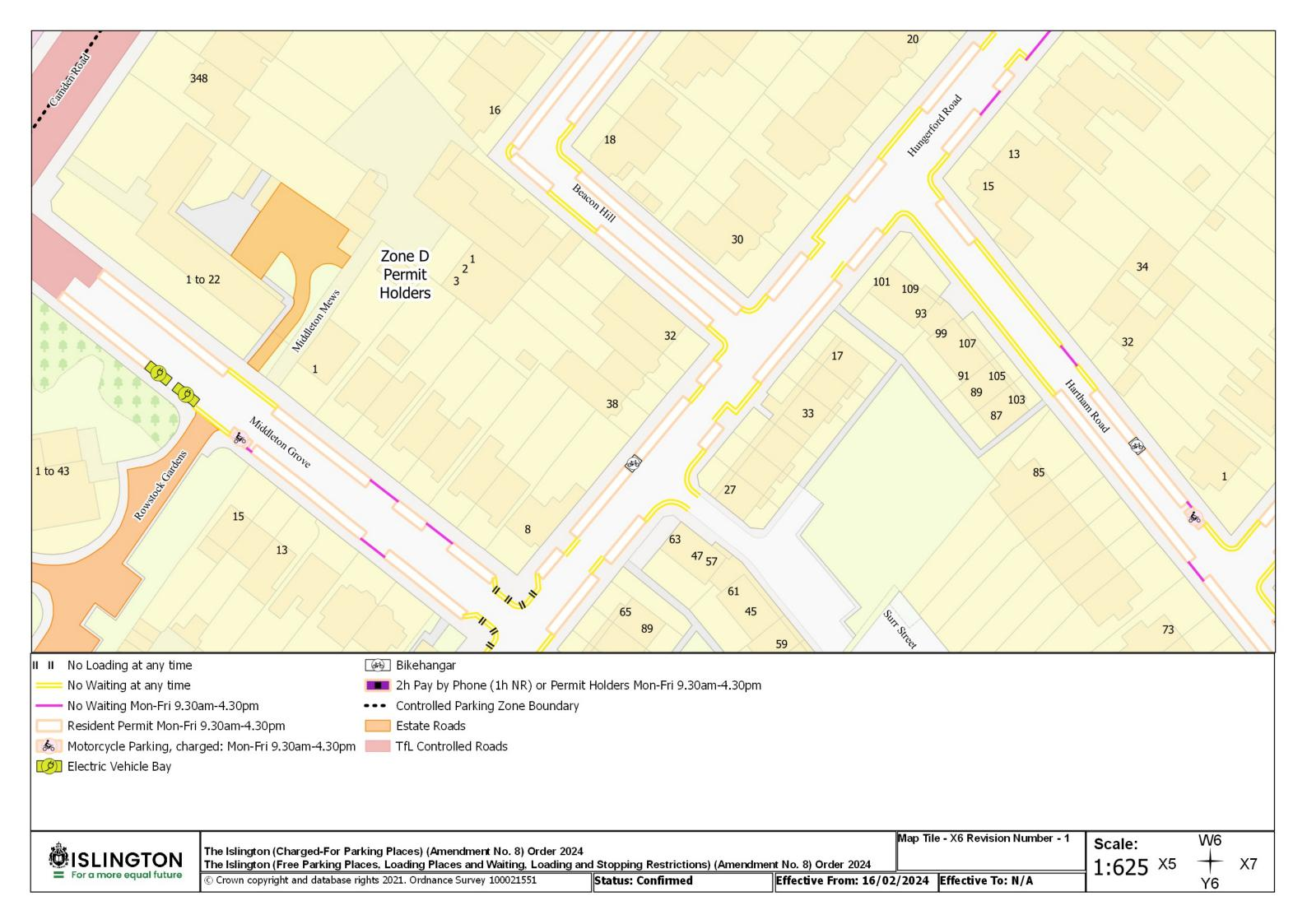


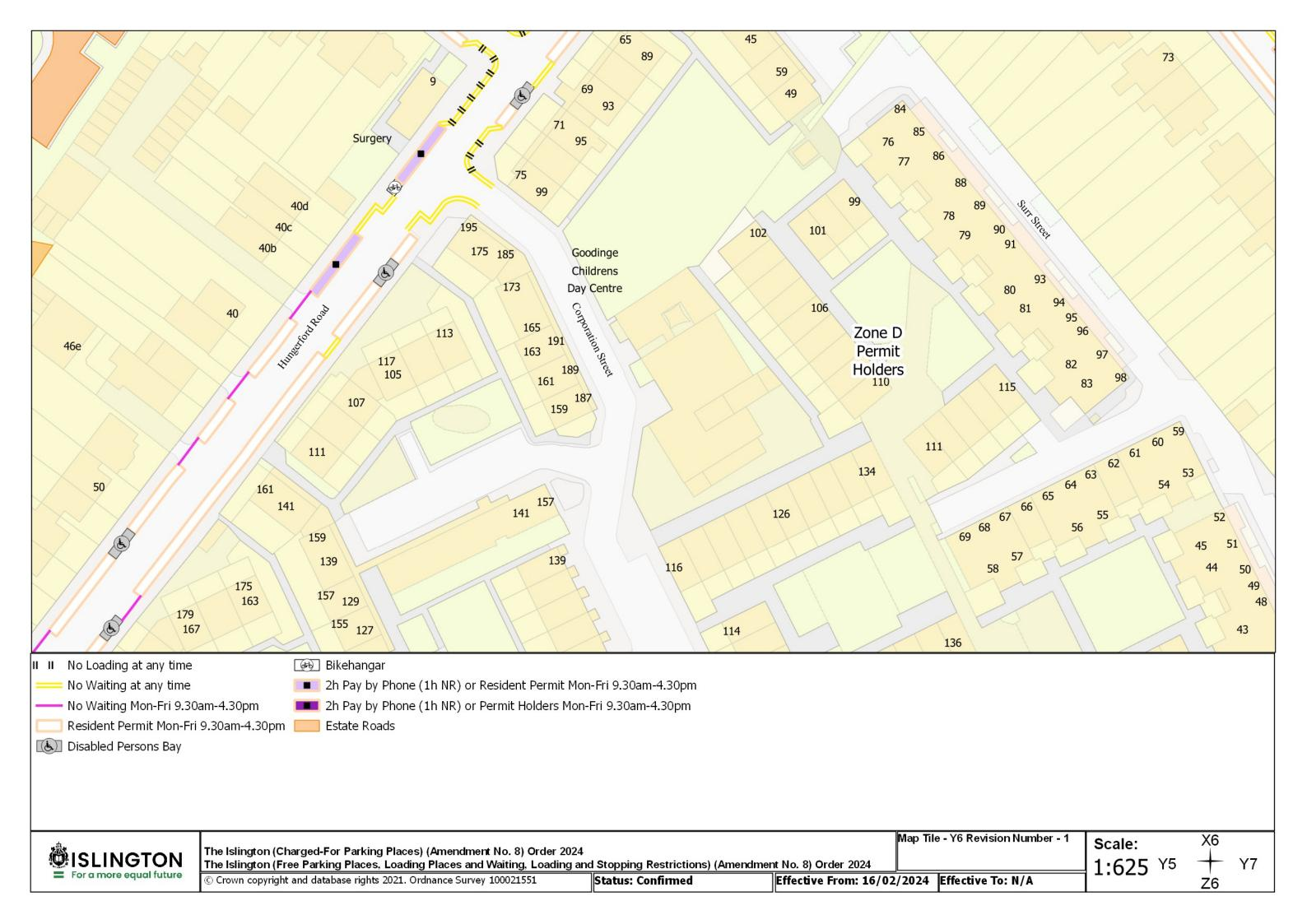


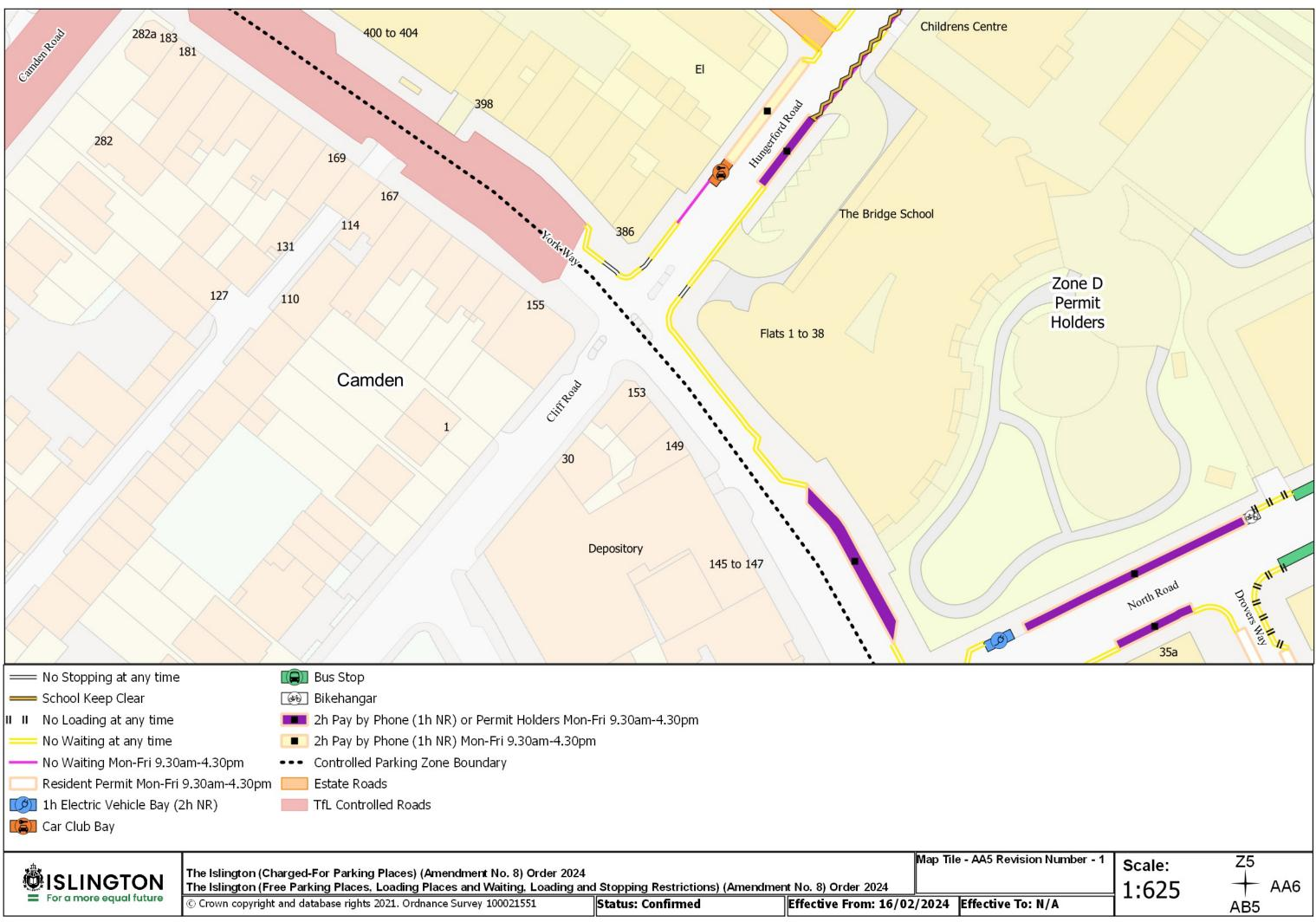




	The Islington (Charged-For Parking Places) (Amendment No. 8) Order 2024 The Islington (Free Parking Places, Loading Places and Waiting, Loading and Stopping Restrictions) (Amendment No. 8) Order 2024			
	© Crown copyright and database rights 2021. Ordnance Survey 100021551	Status: Confirmed	Effective From: 16/02/2024	Effective T







ISLINGION	The Islington (Charged-For Parking Places) (Amendment No. 8) Order 2024 The Islington (Free Parking Places, Loading Places and Waiting, Loading and	I Stopping Restrictions) (Amendmer			
For a more equal future	© Crown copyright and database rights 2021. Ordnance Survey 100021551	Status: Confirmed	Effective From: 16/02/2	2024	ffective To: