

London Borough of Islington

Traffic Management Order

2023/086

The Islington (Charged-For Parking Places) (Amendment No. 30) Experimental Order

2023

Made on ... 6 October 2023

Coming into force on ... 13 October 2023

The Council of the London Borough of Islington, after consulting the Commissioner of Police of the Metropolis, in exercise of the powers conferred by sections 9 and 10(2) of the Road Traffic Regulation Act 1984¹ as amended, and of all other powers thereunto enabling, hereby make the following Order:

Citation and commencement

1. This Order may be cited as The Islington (Charged-For Parking Places) (Amendment No. 30) Experimental Order 2023 and shall come into force on the 13th of October 2023.

Interpretation

2. (1) In this Order:

"Council" means the Council of the London Borough of Islington;

"map schedule legend" means the map schedule legend attached to the Order of 2023 which, when used in conjunction with a map tile, identifies the specific type of parking place designated by Order of 2023 and, where specified, certain of its governing provisions;

"map tile" means an individual map with a specific tile reference, being part of the map based schedule attached to this Order;

"map based schedule" means the collection of map tiles attached to and to be read in conjunction with this Order and listed in Schedule 1 to this Order which depicts the parking places designated by the Order of 2023 and, in conjunction with either the map schedule legend or a map tile label, or both, identifies the type of each particular parking place and, where specified, certain of its governing provisions:

Provided that the Council does not accept responsibility for any inaccuracies contained in the Ordnance Survey data relied upon to create the map based schedule and where a parking place is depicted in the map based schedule, that parking place will continue to apply irrespective of any subsequent changes that have been made to the underlying Ordnance Survey data;

"the Order of 2023" means The Islington (Charged-For Parking Places) (Consolidation) Order 2023², as amended; and

- (2) Any reference in this Order to any enactment shall be construed as a reference to that enactment as amended, applied, consolidated, re-enacted by or as having effect by virtue of any subsequent enactment;
- (3) Unless the context otherwise requires, any expression used in this Order which is also used in the Order of 2023 shall have the same meaning as in that Order.

Substitution of map tiles and amendments of the Order of 2023

- 3. Whilst this Order continues in force and without prejudice to the validity of anything done or to any liability incurred in respect of any act or omission before the coming into operation of this Order, the Order of 2023 shall have effect as though:
 - (a) in respect of any map tile attached to that Order and specified in column 1 of Schedule 1 to this Order, there were substituted by the map tile attached to this Order in Schedule 2 and specified in relation thereto in column 2 of Schedule 1 to this Order.

Designation of Parking Places and application of the Order of 2023 thereto

- 4. (1) Each area on a highway identified in the map-based schedules as a parking place and by way of the map schedule legend as an area signed or marked out, or both, for the use therein of specified classes of vehicles following the conditions specified in this Order in relation to that parking place, is a designated parking place.
 - (2) A parking place shall be bounded on one side of its length by the edge of the carriageway and be an area marked either by a traffic sign or by another method

2023/086/2

² LBI 2023/001

of indicating the extent of a parking place as specified in the Traffic Signs Regulations and General Directions 2016³.

(3) The provisions of the Order of 2023 (other than Articles 4 and 14) shall apply to each area designated as a parking place by this Order as if in those provisions any reference to a parking place included a reference to each area designated as a parking place by this Order.

Installation of parking places and placing of traffic signs, etc.

- 5. The Council shall:
 - (1) place and maintain traffic signs indicating the limits of each parking place;
 - (2) carry out such other work as is reasonably required for the purposes of the satisfactory operation of a parking place.

Power to modify or suspend this Order

6. In pursuance of section 10(2) of the Road Traffic Regulation Act 1984, the Director of Environment and Commercial Operations (or such other Officer of the Council as holds the post of Traffic Manager as defined as defined in section 17 of the Traffic Management Act 2004⁴) or some other person authorised in that behalf by him, may, if it appears to him or that other person essential in the interests of the expeditious, convenient and safe movement of traffic, or of the provision of suitable and adequate on-street parking facilities, or for preserving or improving the amenities of the area through which any road affected by this Order runs, modify or suspend the operation of this Order or any provision of it, save that no modification shall make an addition.

Dated this sixth of October 2023

Tony Ralph

Director of Environment & Commercial Operations

³ SI 2016/362

⁴ 2004 c.18

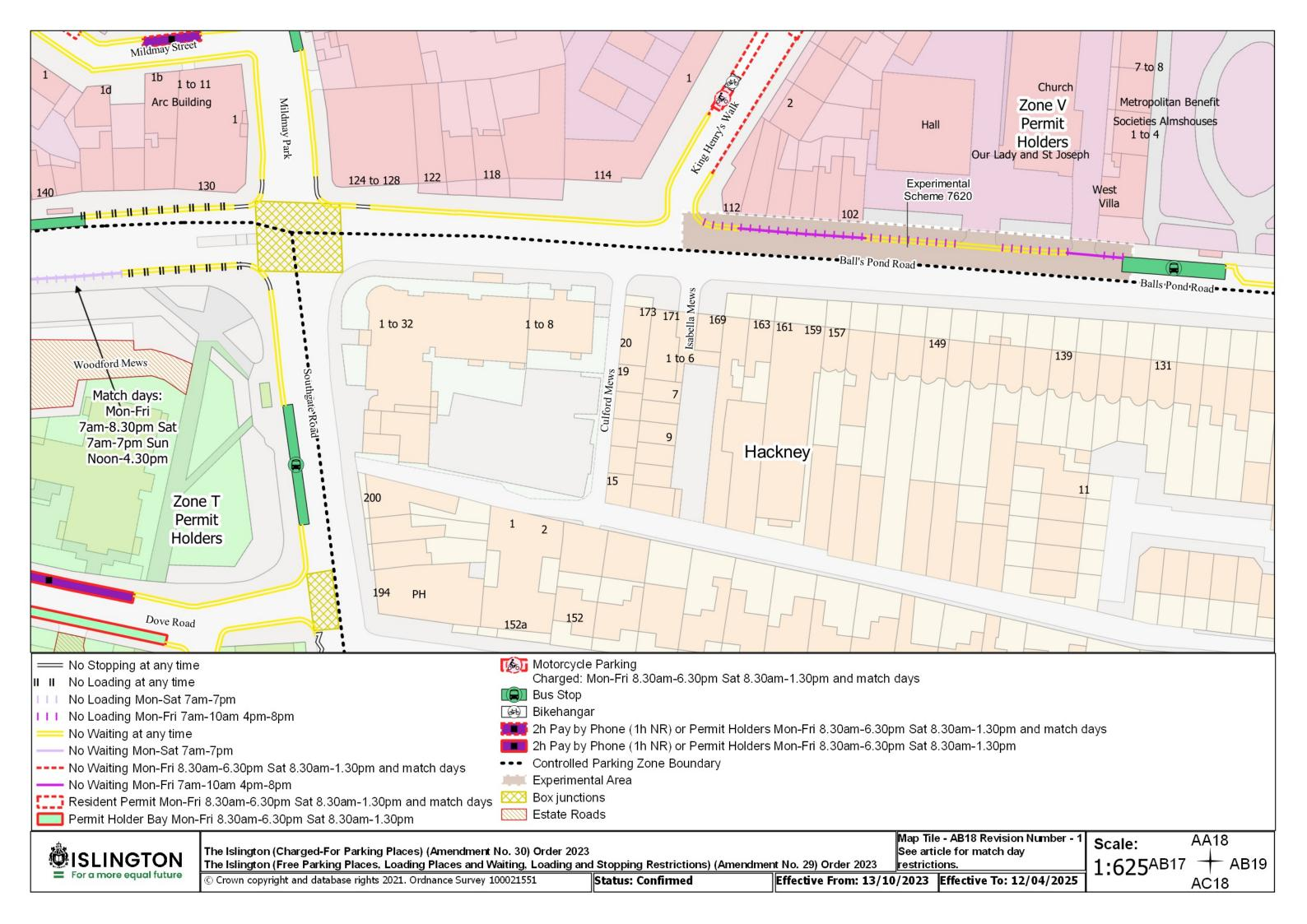
SCHEDULE 1 - see Article 3(a)

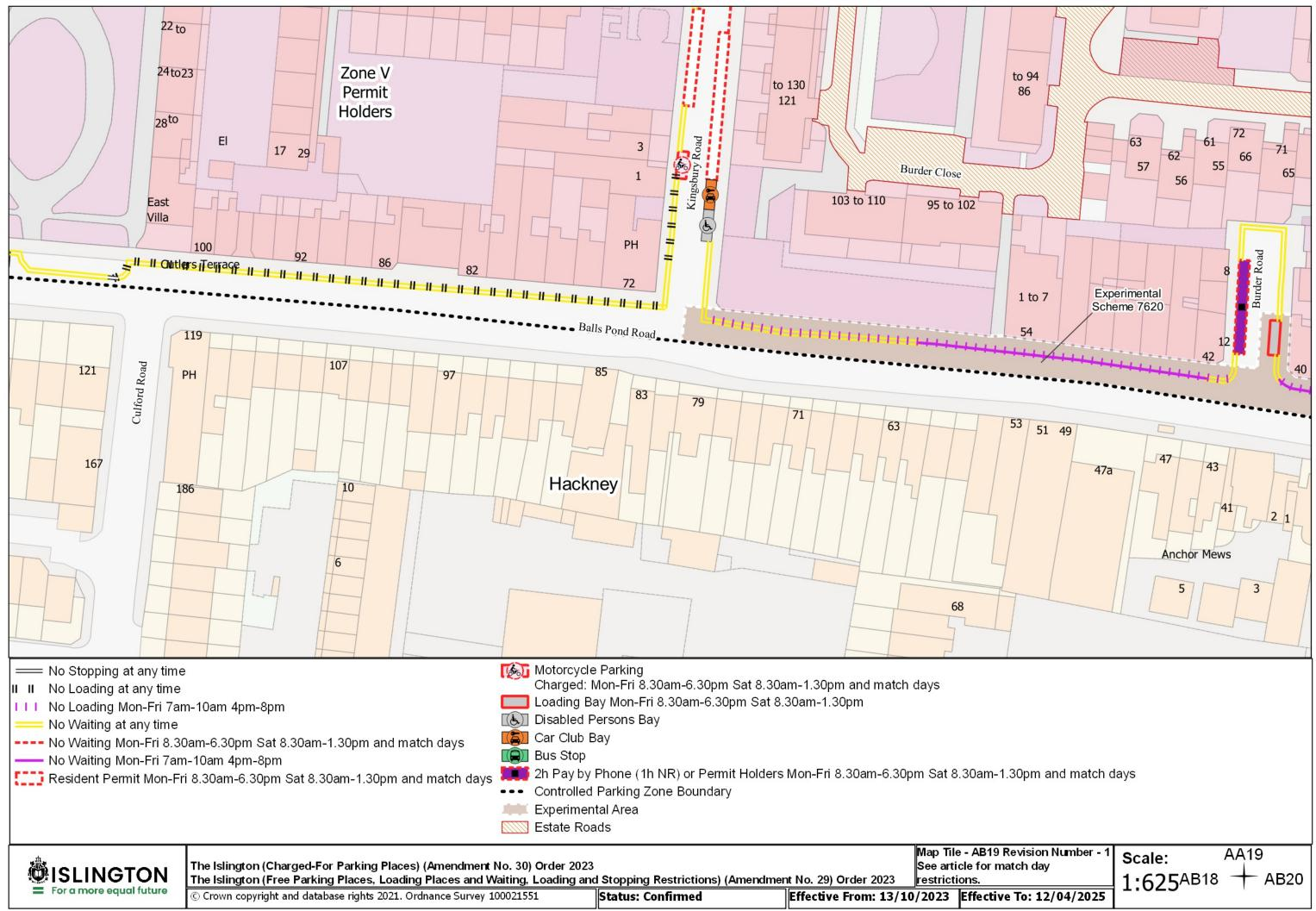
Map tile attached to the Order of	Map tile attached to this	Effective date (3)
2023 (1)	order (2)	
Map Tile AB18 Revision No. 0	Map Tile AB18 Revision No. 1	13/10/2023
Map Tile AB19 Revision No. 0	Map Tile AB19 Revision No. 1	13/10/2023
Map Tile AB20 Revision No. 0	Map Tile AB20 Revision No. 1	13/10/2023

2023/086/4

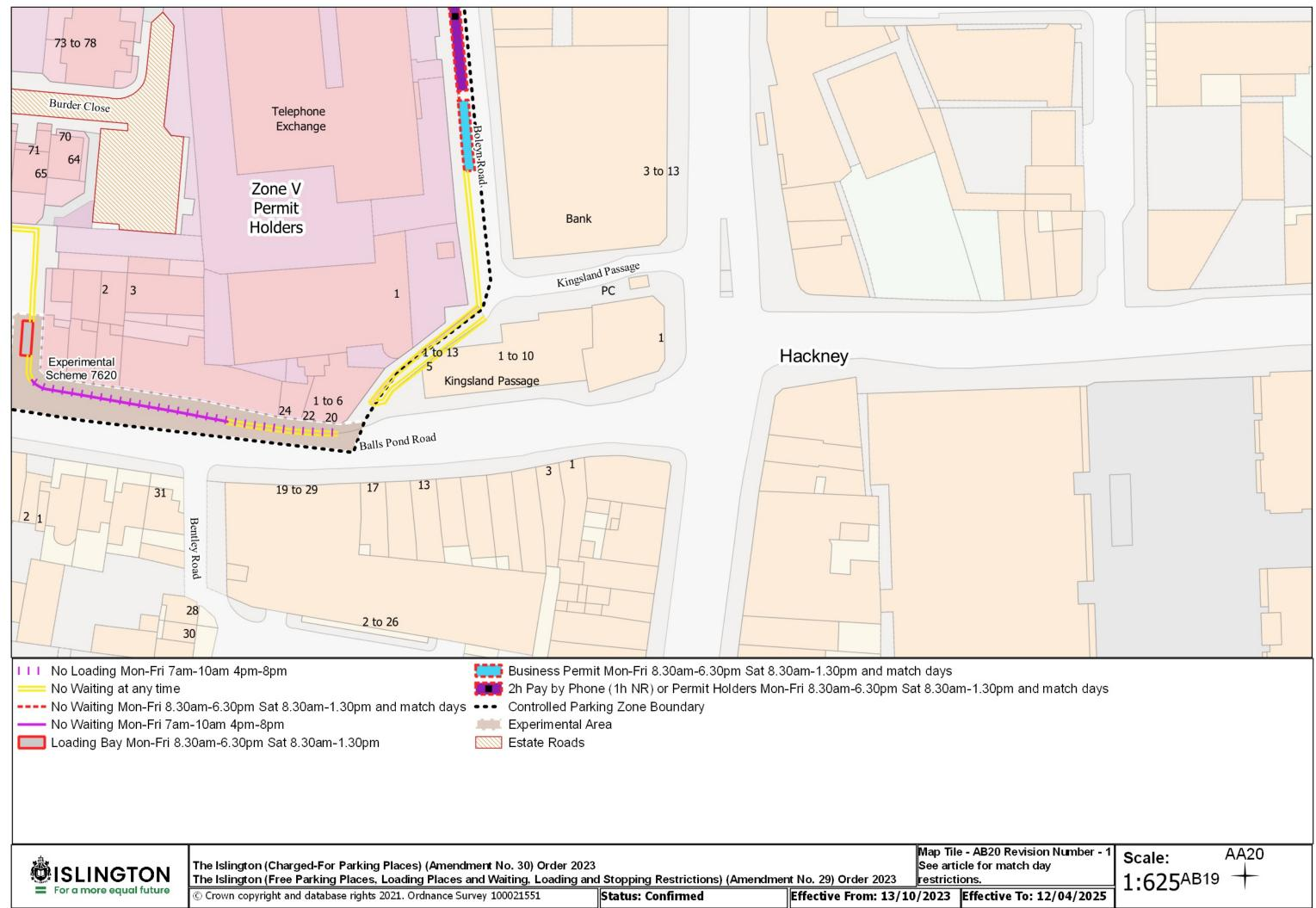
SCHEDULE 2 – Substituted map tiles (see Article 3(a) and Schedule 1)

2023/086/5





	The Isington (Tree Furthing Flaces, Eedang Flaces and Waiting, Eedang and	a etopping Restrictions, (Amename	k (10. 20) Oraon 2020	03(10(10))3
ore equal future	C Crown copyright and database rights 2021. Ordnance Survey 100021551	Status: Confirmed	Effective From: 13/10/	/2023 Effective



the second se				
equal future	© Crown copyright and database rights 2021. Ordnance Survey 100021551	Status: Confirmed	Effective From: 13/10/202	3 Effective To: